

Raynes Park Community Forum

March 2024

5



- Notable progress has been made over recent years to improve the urban realm in Raynes Park, including the former station forecourt, and areas by Skew Arch
- There remains significant opportunity to make further improvements and in doing so:
 - **Support local businesses** by making it a more pleasant place to shop, eat or drink
 - Help to create a new focal point for the town centre (e.g. marketplace)
 - Improve the climate resiliency of the town centre (e.g. through sustainable drainage)
 - Reduce road danger, in particular for more vulnerable people such as children
 - Improve accessibility and connectedness of walking and cycling
- Potential flood alleviation works in the town centre may present a unique opportunity to deliver such improvements
- The Raynes Park Association and Merton Active Travel have worked together to develop a proposal for the Raynes Park town centre
- This is currently "community led" and not a Merton Council proposal any changes to the town centre require multi-party agreement across Merton Council, TfL, Network Rail, Environment Agency, and Thames Water

We would like your initial feedback and reactions to these early stage ideas

2021 "Your Merton" consultation received extensive feedback about Raynes Park town centre

"The atmosphere is unwelcoming, dirty narrow pavements and air pollution"

"More areas for outside cafes, markets etc would bring more sheppers into the area on foot and people would spend more time and money here rather then shooting through in their cars"

"The cycle lane through Raynes Park 'gives up' at the railway station and one way system"

"The centre of Raynes Park needs help. It's noisy, polluted and dirty. It's bad for pedestrians and cyclists and it has no "heart"."

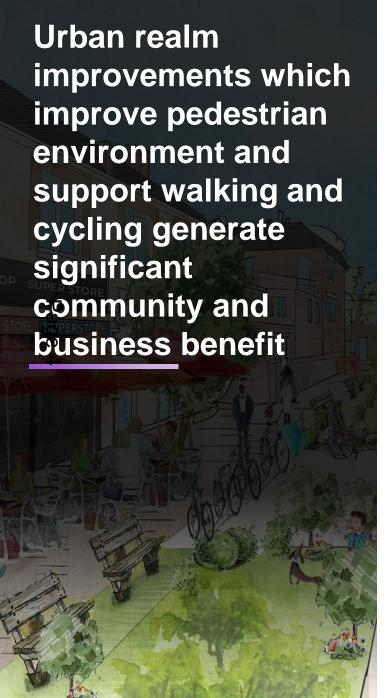


needs removing, but at the very least this crossing needs to be urgently made safer"

"This section of the one way system is all about prioritising motor vehicles driving through local shops and amenities. It's horrendous for anyone to cross the road here."

"Raynes Park is desperate for a town square, community space that doesn't have heavy traffic running through it."

"It has been a sad, inhospitable place to travel through, and the lack of living plants became more noticeable"



17%
Decrease in retail vacancies

7.5%
Increase in rental values

Up to 30%
Increase in retail sales

Double

The number of visits to a high street each month for those who walk compared to those who drive

216%
Increase in people stopping, sitting and socialising

8 design goals considered as principles used to inform the design of potential improvements to the urban realm in Raynes Park



Attractiveness

Improve attractiveness of Raynes Park as a shopping / dining destination through improvements to the urban realm



Identity

Create a renewed sense of identity for Raynes Park through the creation of a new focal point (e.g. rain gardens / market square)



Locality

Create opportunities to support local independent businesses (e.g. market square)



Safety

Reduce road danger faced by pedestrians and cyclists (in particular at crossings)



Connectivity

Close the 'missing link' in Merton's cycle network, and make it easier and more attractive to visit Raynes Park shops as a pedestrian or cyclist (e.g. reduce barriers created by the one-way system to pedestrian journeys, improve cycle parking)



Sustainability

Support climate resiliency (e.g. through improved tree cover and SuDS)



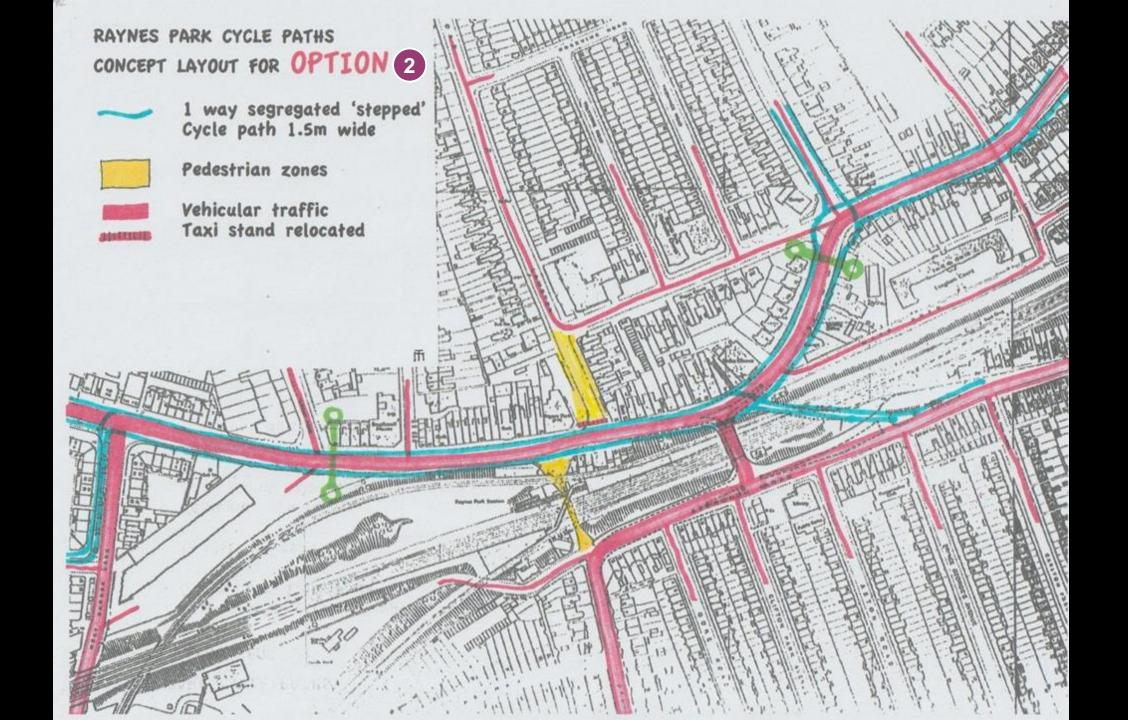
Continuity

Ensure loading access and bus turnaround facilities are maintained



Accessibility

Ensure those with disabilities or other mobility requirements are able to move around Raynes Park safely and easily



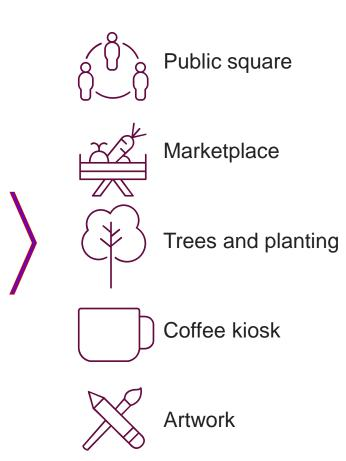


Lambton Road *illustrative concept*


Further options exist to transform area south of Skew Arch as part of any future scheme



Dual carriageway adjacent to Skew Arch could be converted to single carriageway, creating new public space with a range of potential uses



Removal of the one way system creates a range of potential benefits for Raynes Park



Improvements to town centre



More pleasant shopping environment



Improved outdoor trading and dining



Improved accessibility for those with disabilities or other mobility requirements



Improved safety for pedestrians and cyclists

Potential new community amenities



Marketplace



Trees and planting



Rain gardens for flood alleviation



Sculpture or other focal point



Cycle parking spaces



Many options available to transform the town centre
Option also exists to maintain loading access at specified off peak times

These proposals are currently a 'community-led' proposal; significant effort remains for this to become a reality

Several open design questions remain that require professional input

Where will buses serving the 200 route certainate?

2

- Will phasing of traffic lights by Railway Bridge be able to accommodate all traffic without generating significant tailbacks?
- Will level and gradient of road under Railway Bridge be able to accommodate turning HGVs?

Council support needed to progress to detailed design and carry this scheme forward



Professional planning, urban design and modelling of traffic impact



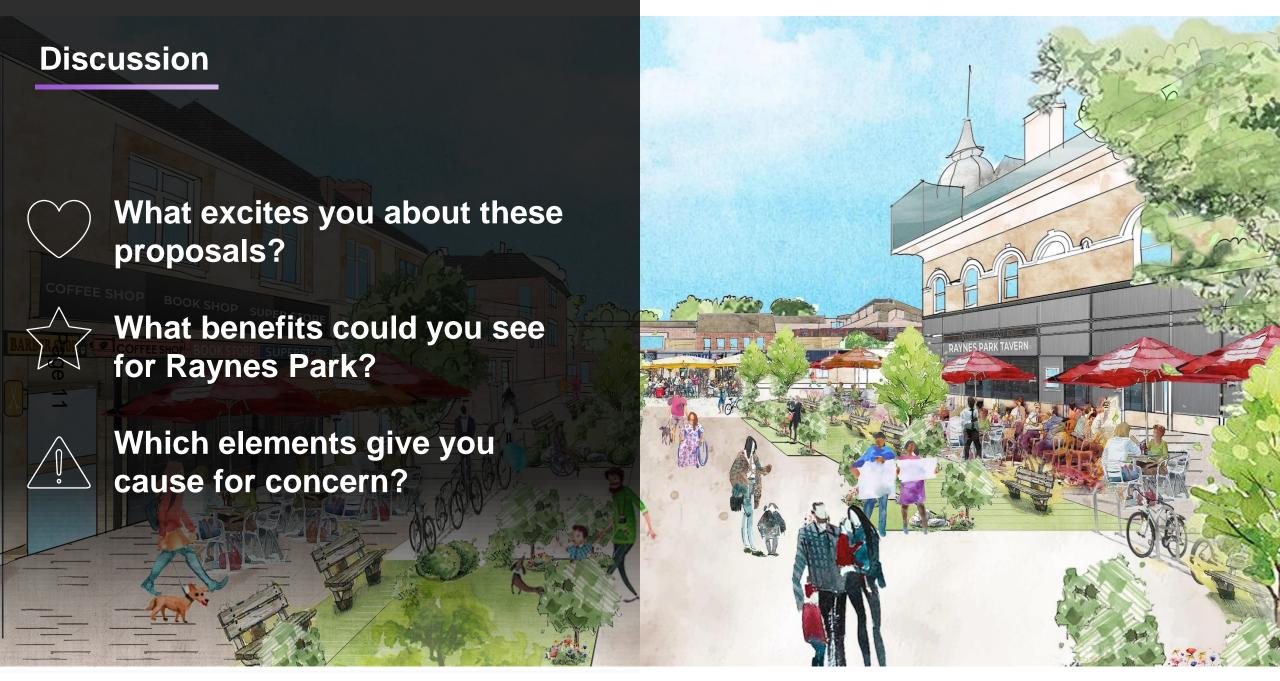
Broader community / stakeholder engagement



Multi-party design and funding discussions between Merton Council, TfL, Environment Agency Thames Water and Network Rail



Delivery



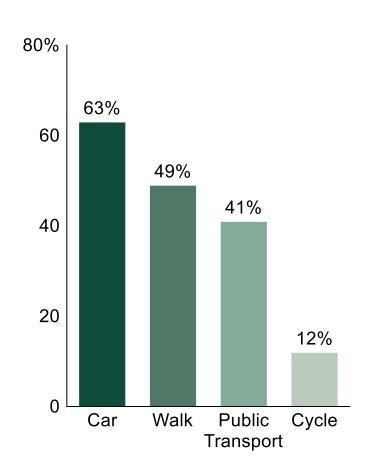
Proposed study area encompasses the town centre on both north and south sides of the railway

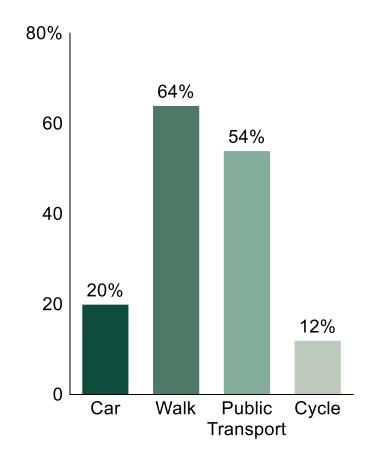


Business owners may overestimate their customers' car use

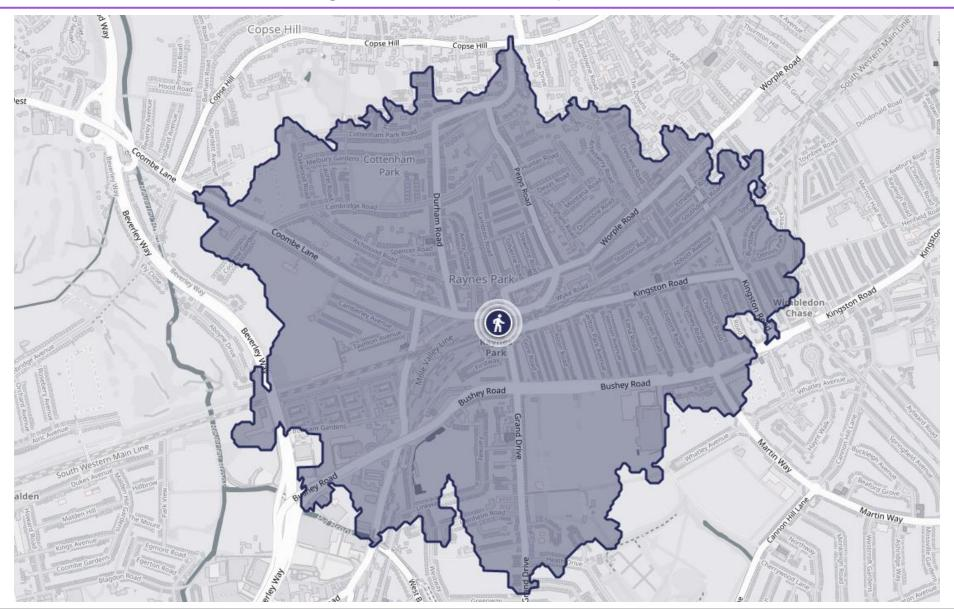
Example: Lea Bridge Road How business owners think their customers travel to the area

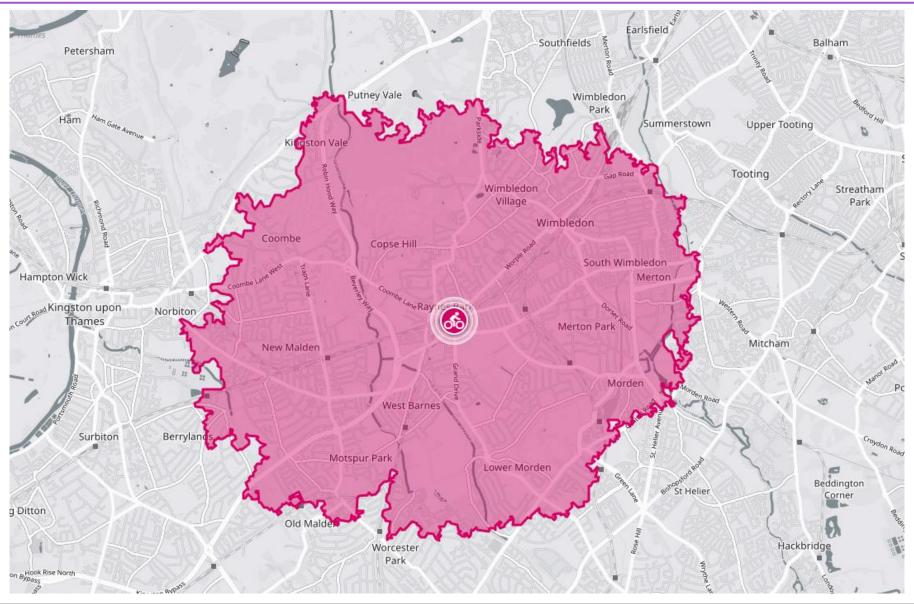
How shoppers say they travel to the area



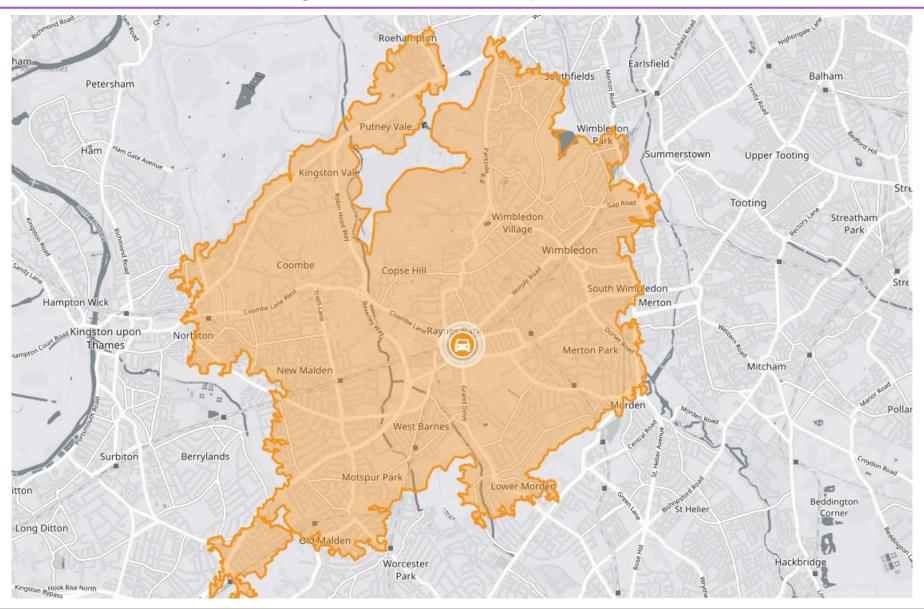


Areas within a 15 minute walking distance of Raynes Park



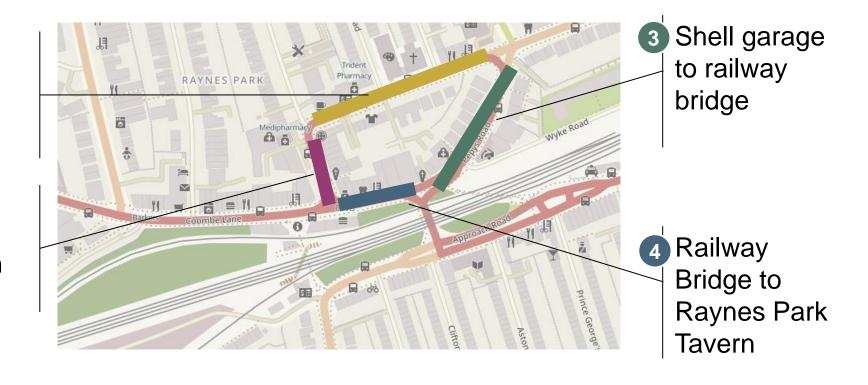


Areas within a 15 minute driving distance of Raynes Park



Four options considered for pedestrianisation of part of one-way system

- 1 Lambton Road Medical Centre to Shell garage
- 2 Lambton Road Medical Centre to Raynes Park Tavern



Key:



Four options considered for pedestrianisation of part of one-way system

Point of closure

Size of pedestrian area

Proximity to shops

Manageable road network impact

Lambton Road

Medical Centre to

Shell







High road network impact with two junctions in close proximity and access issues

Lambton Road
Medical Centre to
Raynes Park
Tavern









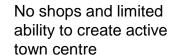
Option prioritised for further study

Shell to Railway
Bridge









Railway Bridge to
Raynes Park
Tavern









Small number of shops and complex routing for trips between Railway Bridge and Coombe Lane

This page is intentionally left blank